SMMA





City of Lawrence Oliver Partnership School

Lawrence Alliance for Education

September 8, 2021

Agenda

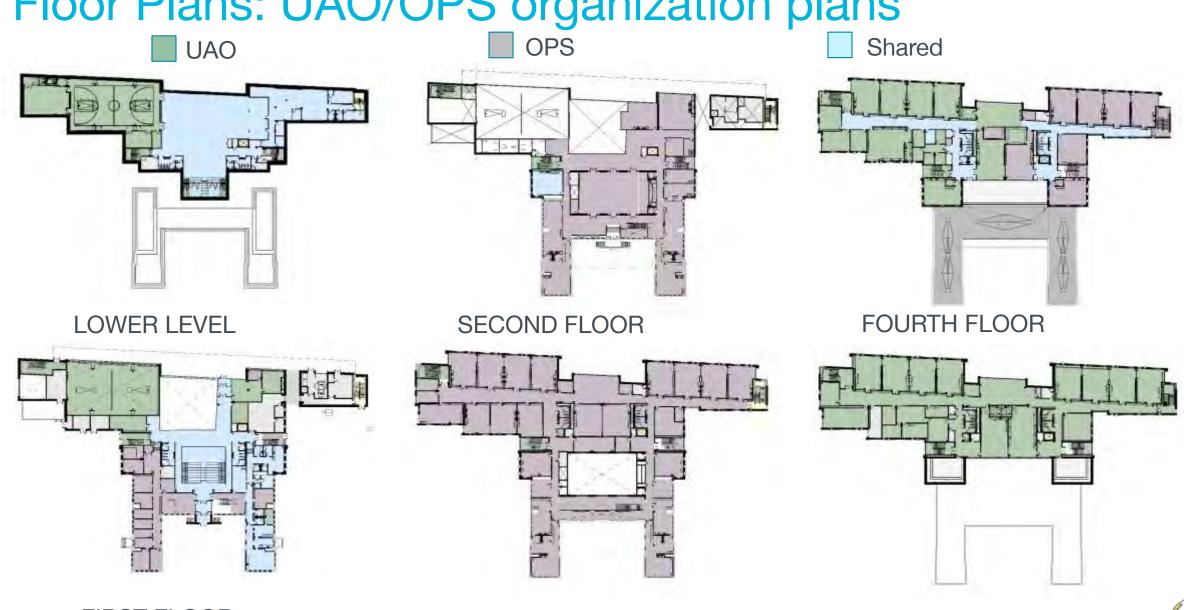
- Introductions
- Schedule
- Plan Updates
- Site Permitting
- Historic Coordination
- Utilities Planning
- Building Exteriors
- Cost Estimating Update



Schedule

PHASE	2021				2022												2023						2024										2025		
		AN	NJ	1	A S	0	N	D	F	М	Α	M J	j	A	s c	O N	D	JF	N	A M	į	JA	5	0	N E)]	F	M	Α	MJ	1	A S	s o	N E	Jan
Design Development																																			
Construction Documents	3				'n											ij																			
Early Package #1 Sitework, Demo, Abatement							Ĭ									iik											P	ic							
Early Package #2 Concrete, UG Utilities, WP						1																			ij	1									
Early Package #3 Steel																										Ī									
Bidding (balance of Project)						Γ																	Γ												
Construction						Γ																													
Early Package #1 Sitework, Demo, Abatement						I													L																
Early Package #2 Concrete, UG Utilities, WP								ij																											
Early Package #3 Steel														Ξ					ij.											Ţ					
Balance of Project						I																													
Sustantial Completion				П																													3	1	
Move In										U			I																						
Frist Day of School																																			7

Floor Plans: UAO/OPS organization plans




FIRST FLOOR

THIRD FLOOR

FIFTH FLOOR

Historic Coordination & Exploratory Work

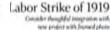


- Structural Analysis
 - Foundations
 - · Walls, Floors & Roof
- Historical
 - Materials Analysis
- Environmental
 - Energy Efficiency
- Educational
 - Space Implications

















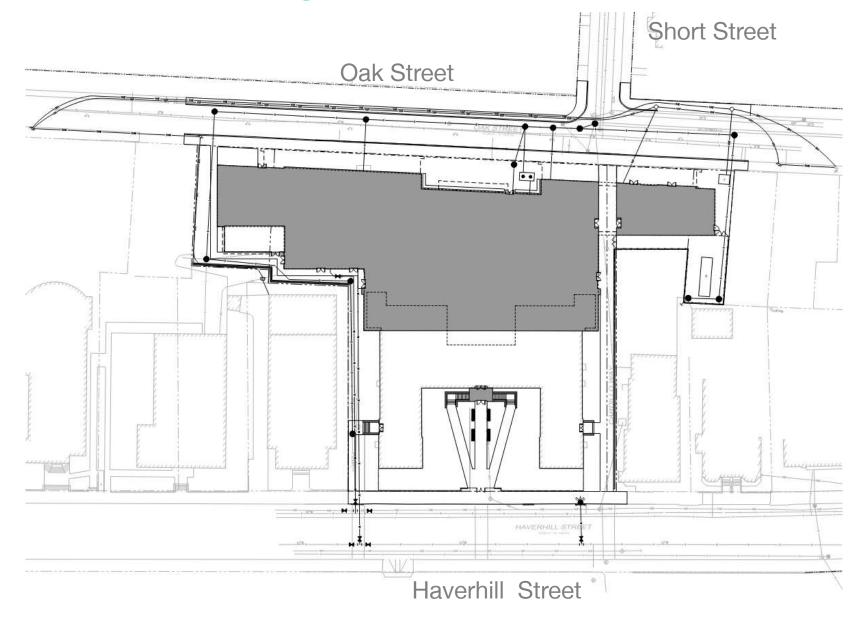






Utilities Planning & Site Investigations

- Sewer
 - Oak Street Connection
 - Grease Trap (Kitchen)
- Water
 - . Domestic
 - Fire Protection
- Electric
- Telecom
- Site Surveys
- Geotechnical Borings
- Geo Environmental
- Ambient Sound Levels
- Storm Water Analysis



Overall Building 3D Views Southwest



Overall Building 3D Views Northwest



Digital Modelling



Site Permitting

Variances Approved 08/26/21:

- Building Height
- Front Yard Setback (Oak Street)
- Lot Coverage
- Building Coverage
- Open Space
- Parking

Site Plan Approved 09/01/21



Material Expression: Site















Cost Estimating & Enabling Update

Enabling:

- Use of O'Neil park
- Early Utility packages for Oak Street
- Early Haz mat & Demolition

Budget & Current Market Conditions







Thank you

